

Lava Fire - Mt. Shasta, California; June 28, 2021

Source: Jan Jacobson personal photo; June 28, 2021.

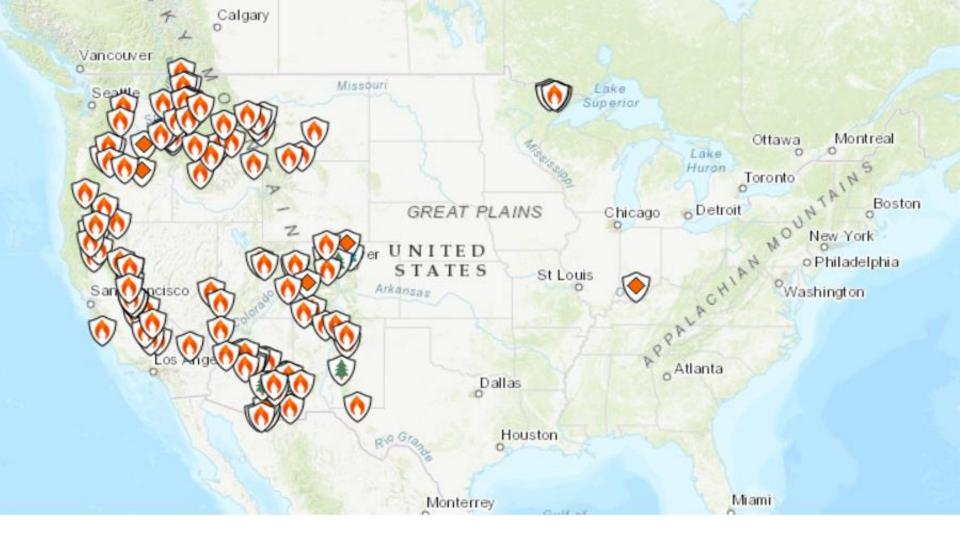




Jack Fire – East of Rosberg Oregon; July 11, 2021

<u>Source: https://pamplinmedia.com/wbi/152-news/515005-411628-local-firefighters-battle-blazes-in-oregon-Washington</u>; Download: July 11, 2021. Courtesy Photo: ODOT – Jack Fire east of Roseburg near Glide.

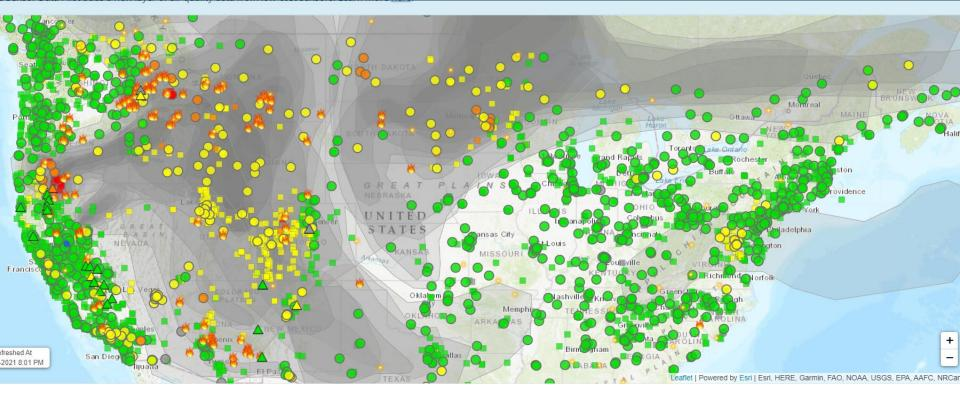




Active Fire Incident Locations: As of July 11, 2021

Source: https://inciweb.nwcg.gov/incident/7267/ Download: July 11, 2021





AirNow as of July 11,2021; 8:10pm PST.

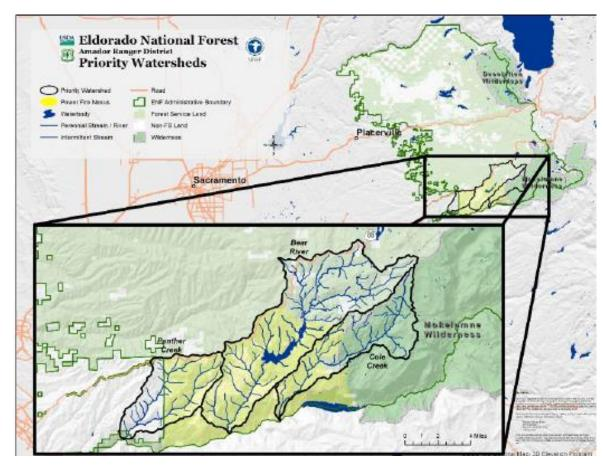
AirNow is a partnership of the U.S. Environmental Protection Agency, National Oceanic and Atmospheric Administration (NOAA), National Park Service, NASA, Centers for Disease Control, and tribal, state, and local air quality agencies.

Source: https://fire.airnow.gov/?lat=38.7977986&lng=-121.31983790000001&zoom=10



2004 Power Fire, Northern California

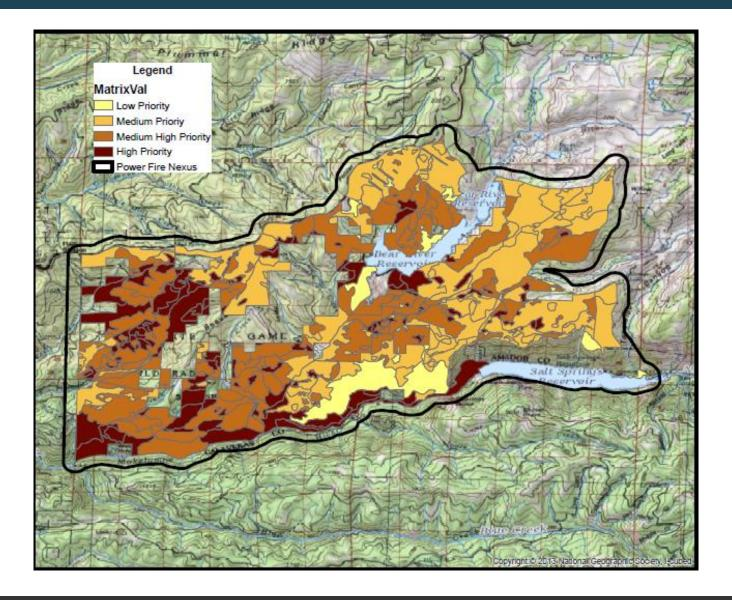
- Approximately 17,000 acres burned in Eldorado National Forest and on private timberlands
- Panther Creek,
 Bear River and
 Cole Creek
 watersheds
 identified as
 priority
 watersheds in
 2016 NFWF RFP



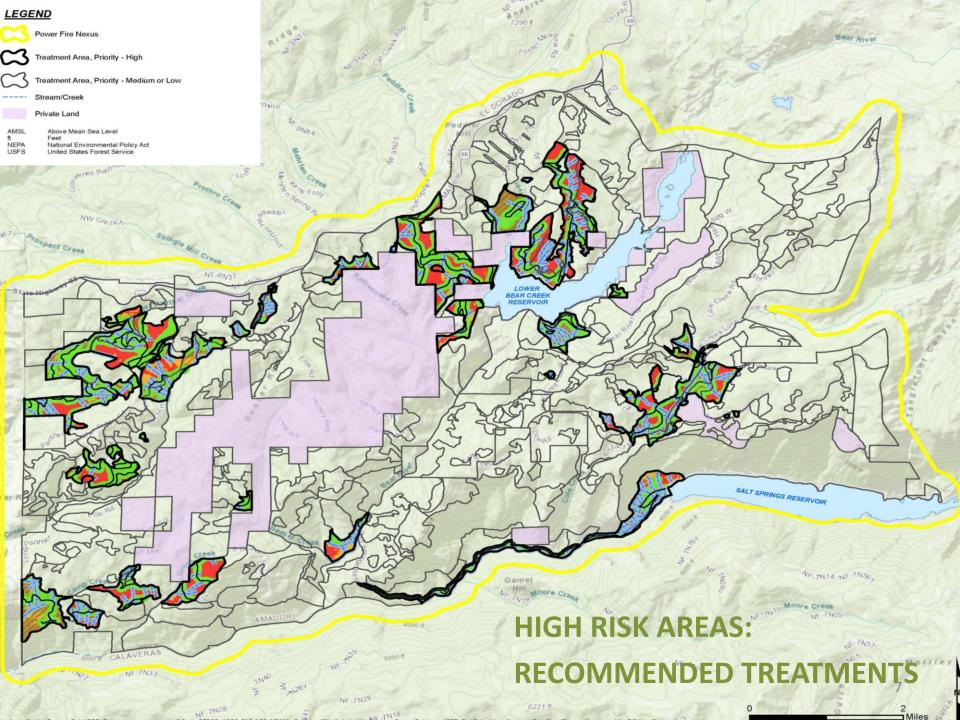
Source: 2019 NFWF Grant RFP



Power Fire Area – Prioritize Areas for Fuel Reduction Treatment










11, 2021; COURTESY PHOTO: INCIWEB.NWCG.GOV - State fire crews set backfires near Cry Creek to block the Jack Fire advance in the Umpqua National Forest.



Source://www.nationalgeographic.com/science/article/climate-change-increases-risk-fires-wstern-us. Download July 9,2021.





Lava Fire - Mt. Shasta, California; June 28, 2021

Source: Jan Jacobson personal photo; June 28, 2021.

